



Vessel Transits Through Olympic Coast National Marine Sanctuary and Area to Be Avoided (ATBA) - 2014 Estimated Compliance

Introduction

Designated in 1994, Olympic Coast National Marine Sanctuary (OCNMS or sanctuary) is a place of regional, national and global significance. The sanctuary, which is connected to both the Big Eddy Ecosystem and the California Current Large Marine Ecosystem, is the site of one of North America's most productive marine regions and spectacular, undeveloped shorelines. Potential release of oil or other hazardous material from a major marine accident is regarded as the most serious threat to resources within and qualities of the sanctuary. Prevention of spills is therefore one of OCNMS's highest priorities. As a steward of these vitally important natural resources, OCNMS will continue to collaborate with other agencies and user groups to reduce the potential for oil spills and improve contingency planning for spill response. OCNMS's major oil spill prevention initiative is an International Maritime Organization (IMO) designated Area to be Avoided (ATBA). This report is the sanctuary's annual reporting of estimated ATBA compliance rates. Data from Automatic Identification System transceivers received by satellite (S-AIS) is collected, vessel details are added and compliance to the ATBA is evaluated. Our evaluation of

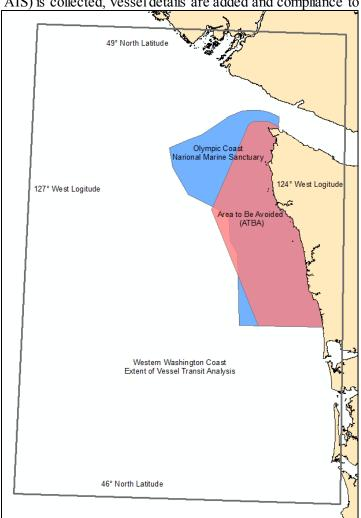


Figure 1: Vessel Transit Analysis Area.

the 2014 vessel transits off the Washington coast shows compliance rates similar to 2013 (97.0% in 2013 and 97.8% in 2014). Estimated compliance of the ATBA continues to reflect a high degree of cooperation by the maritime industry.

Background

During the sanctuary designation process. NOAA worked with the U.S. delegation to the IMO to designate an Area to be Avoided (ATBA) off the coast of Washington to reduce the risk of marine casualties including oil spills, and the resulting environmental damage to Olympic Coast National Marine Sanctuary. For more information on the ATBA see the attached informational flyer (Figures 10 and 11) or visit http://olympiccoast.noaa.gov/ protect/incidentresponse/atba.html. This flyer is also included in the Washington Department of Ecology's (Ecology) Vessel Entries and Transits for Washington Waters (VEAT) publication and U. S. Coast Guard Sector Puget Sound Vessel Traffic Service's (VTS) User's Manual. In addition ATBA boundaries and provisions are included in official navigational products, such as nautical charts and Coast Pilot 7.

ATBA Provisions

All ships and barges that carry oil or hazardous materials as cargo, and all ships 400 gross tons and above, solely in transit are advised to transit outside of this ATBA. OCNMS, in cooperation with the U.S. and Canadian coast guards, monitors vessel compliance under this voluntary program. While the ATBA does not apply to government vessels, the sanctuary, in partnership with the U.S. and Canadian coast guards, seeks to ensure that government vessels comply when in transit. This includes NOAA, U.S. and Canadian Coast Guard vessels and the U.S. Navy.

It is important to understand the implications of the ATBA provision "solely in transit". The ATBA was not intended to preclude lawful operations of vessels within the ATBA. Good examples include fishing, search and rescue, and research vessels that may conduct operations off Washington's outer coast. When these vessels are moving through the area en route to working grounds beyond the ATBA, or solely in transit, we request their compliance with the ATBA.

While we recognize that there are vessels over 400 gross tons that are legitimately conducting operations in the ATBA, we do not attempt to adjust the estimated compliance numbers to account for this. For that reason some vessel types, such as fishing and research vessels, will likely show an artificially lower compliance rate because all their occurrences in the ATBA are counted as non-compliance. The reason for this approach is the difficulty of determining the nature of some transits. In some cases it is fairly obvious from the nature of the track line that a research or fishing vessel is conducting operations, in other cases it is not as obvious. This challenge is even more pronounced when using S-AIS data. Due to this difficulty and in order to be consistent from one year to the next, OCNMS does not make adjustments to the compliance estimates for individual vessel transits based on perceived operations.

ATBA Compliance Reporting

From 2004 through 2011 Ecology published estimated ATBA compliance rates as part of their annual VEAT publication. VEAT is offered by Ecology in response to public requests for information about commercial vessel traffic in Washington waters. There is considerable overlap between the VEAT report and OCNMS's vessel monitoring efforts and the reason the two reports were for a time coordinated. When OCNMS made significant changes to their monitoring methods, additional documentation was needed. This led to the need, starting in 2012, for an independent OCNMS report. Both the VEAT (2004-2011) and OCNMS (2012-2014) reports can be downloaded at http://olympiccoast.noaa.gov/protect/ incidentresponse/vesseltraffic.html. VEAT reports following 2011 can be downloaded at Ecology's publication page, https://fortress.wa.gov/ecy/publications/.

Discussion of Data

In 2012 the sanctuary changed data sources from Canadian Coast Guard radar data to data from vessel's S-AIS. This change in the data source provides both an improvement in spatial data coverage (the southern part of the sanctuary is now included), as well as a reduced number of positions describing transits (S-AIS data has occasional gaps in coverage), and a loss of some value-added information formerly provided by Canadian Coast Guard vessel traffic operators, such as information on tugs towing oil or chemical barges. For the initial analysis of the S-AIS data, the geographic area from 46° to 49° North Latitude and from 124° to 127° West Longitude was selected, an area covering the entire outer coast of Washington state (see Figure 1). Data from the expanded study area requires significant staff time to process, but provides improved context for understanding vessel traffic patterns. It also has value to the marine spatial planning efforts of the state of Washington, see http://www.msp.wa.gov/. The

sanctuary will continue this level of effort in 2015, but will continue to evaluate the increased processing effort vs. the utility of monitoring the larger area as demands on limited staff resources change. There is also an ongoing discussion within NOAA on the various benefits of monitoring vessel traffic and seeking improved sources of data for monitoring vessel traffic across wider areas.

Due to the use of different data sources, OCNMS vessel classification has varied over the years. The shift from Canadian vessel radar to S-AIS data resulted in some changes in vessel type categorization between 2011 and 2012, and additional minor modifications were made in 2013 and 2014. When possible we are consistent with previous vessel type descriptions, as well as those vessel types that are in common usage, e.g., such as those used by Lloyd's Register. For certain types of analysis we group similar vessel types into one of six vessel classes (see Table 1).

Table 1: Changes to Vessel Types from 2011-2014

2011 Vessel Types	2012-2014 Vessel Types	Vessel Classes	
Bulk Carrier	Bulk Carrier	CARGO	
Ore-Bulk-Oil Vessel (OBO)	Bulk Carrier	CARGO	
Cable Layer	Cable Layer	MISC	
General Cargo Ship	Cargo Ship	CARGO	
Heavy Load Carrier	Cargo Ship	CARGO	
Non-oil Tanker	Chemical Carrier	CARGO	
Chemical Tanker	Chemical Carrier	TANKER	
Container Ship	Container Ship	CARGO	
	Dredger	MISC	
	Drill Ship	MISC	
Fishing Vessel	Fishing Vessel	FISHING	
(LPG) and (LNG) Carrier ¹	Liquefied Gas Carrier	TANKER	
Oil Tanker	OilTanker	TANKER	
Cruise Ship	Passenger Ship	PASSENGER	
	Pollution Control	MISC	
	Private Vessel	MISC	
	Public Vessels ²	MISC	
Refrigerated Ship	Refrigerated Cargo	CARGO	
	Research Ship	MISC	
Roll-on Roll-off Vessel (RoRo)	RoRo Cargo Ship	CARGO	
	Supply Ship	MISC	
	Tug	TUG	
Articulated Tank Barge (ATB)	Articulated Tug Barge 3	TUG	
Tugs with Chemical Barge	Tug	TUG	
Tugs with Oil Barge	Tug	TUG	
Vehicle Carrier	Vehicle Carrier	CARGO	

¹ Liquefied Petroleum Gas (LPG) Liquefied Natural Gas (LNG) are types of Liquefied Gas Carriers.

² The ATBA does not apply to Public Vessels and they are not included in the estimated compliance table. OCNMS collects this information and it may be used for different types of analysis.

³ From 2012-2013, Articulated Tug Barge (ATB) vessels were included in the vessel type Tug; starting in 2014 ATB vessels will be broken out into their own category.

Change in 2014 Reporting

For the calendar year 2014, we added Articulated Tug Barges (ATB) as a separate vessel type. In 2012 and 2013, ATBs were included in the Tug vessel type. Prior to 2012 and from 2014 going forward, we will track them as a separate vessel type. An articulated tug barge is a tug-barge combination (see Figure 2), where the tug makes a mechanical connection to a specially designed barge. There are some operational advantages to this type of system, and reportedly ATBs are an increasing part of the west coast oil products trade, which is the reason why we will start tracking them separately. In 2014 there were 384 transits by 33 unique ATBs off the Washington coast.



Figure 2: Articulated Tug Barge (ATB) Resolve positioned in the notch of its barge and made fast by a mechanical connection.

Table 2. Estimated ATBA Compliance Rates for 2014 (vessels > 400 GT)

Vessel Type	Outer Washington Coast Transits ⁴	Transits passing through the Sanctuary ⁵	Transits passing through the ATBA within the Sanctuary ⁶	Estimated ATBA Compliance Rate ⁷
	1	2	3	4
Articulated Tug Barge	384	302	2	99.3%
Bulk Carrier	5496	1600	14	99.1%
Cable Layer	16	7	0	100%
Cargo Ship	510	185	7	96.2%
Chemical Carrier	235	123	2	98.4%
Container Ship	2281	971	4	99.6%
Dredger	46	2	0	100%
Drill Ship	0	0	0	
Fishing Vessel	400	147	42	71.4%
Liquefied Gas Carrier	23	6	0	100%
Oil Tanker	984	556	4	99.3%
Passenger Ship	454	208	2	99%
Pollution Control	16	2	2	0%
Private Vessel	25	16	10	37.5%
Refrigerated Cargo	22	10	0	100%
Research Ship	37	13	3	76.9%
RoRo Cargo Ship	315	76	1	98.7%
Supply Ship	10	4	0	100%
Tug	255	80	7	91.2%
Vehicle Carriers	904	368	4	98.9%
TOTAL	12,413	4,676	104	97.8%

⁴ The vessel transits in Column 1 are from S-AIS data and include commercial vessels greater than 400 gross tons. This is a larger geographic area than has been reported on prior to 2012.

⁵ Column 2 includes a subset of the S-AIS vessel transits through the sanctuary.

 $^{^6}$ Column 3 includes a subset of the sanctuary vessel transits that also go through the ATBA . These are vessels potentially not complying with the provisions of the ATBA .

⁷ Column 4 shows the percentage of vessels transiting through the sanctuary that stayed out of the ATBA. {Column 4 = 1 - (Column 3/Column 2)}. This is used as an estimate of compliance with ATBA provisions.

Visual Representation of Data

In 2013, OCNMS produced annual vessel density maps as a pilot project, and for 2014 we have produced maps in the same format (Figures 3-9). To facilitate ease in analysis, we have used the six vessel classes as opposed to the 20 vessel types shown in Table 1. These density maps represent all vessels with an S-AIS transponder that have transited Washington's outer coast, regardless of tonnage. For this reason, care should be taken in comparing the Estimated ATBA Compliance Rates (Table 2), which only include vessels 400 GT or larger, with the vessel density maps (Figures 3-9).

S-AIS data are provided as points along a vessel transit. The point data include vessel identification, vessel location and a date/time stamp for monitoring the vessel movement. The number of points included in any vessel transit is related to the number of satellites that capture the AIS signal from the vessel transponder and the speed of the vessel as it moves through the area of interest. In the current satellite configuration there are occasional data coverage gaps. To create the vessel density maps, the area of interest was divided into 1km² grid cells. The number of unique vessel transits, as represented by individual S-AIS points, was counted for each grid. The grid values were then binned by three traffic intensity classes, representing a relative measure of low, medium and heavy traffic use zones.

Vessel patterns for the heavy use vessel traffic zones are readily visible in the density maps. The medium and low density zones, however, show the limitation of using intermittent or infrequent S-AIS data as the only source of vessel transit information. Vessel transits have 'gaps' caused by grids that do not have a recorded data point. Illustration of transit patterns could be improved by additional satellite coverage or the use of terrestrial AIS stations, which would better represent transits in lower density areas. Denser point data would also allow the creation of line transits for vessel density tracking, further improving compliance estimates and expanding the utility of these products for coast-wide applications.

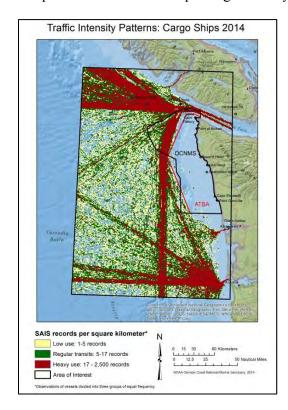


Figure 3: Cargo Ship use of WA outer coast, 2014.

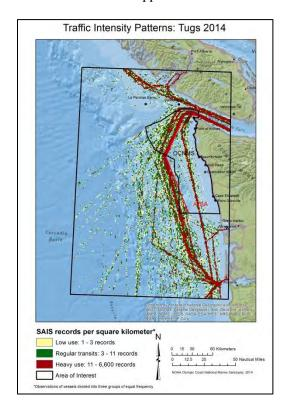


Figure 4: Tug use of WA outer coast, 2014.

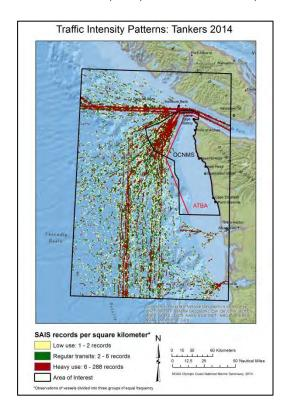


Figure 5: Tanker use of WA outer coast, 2014.

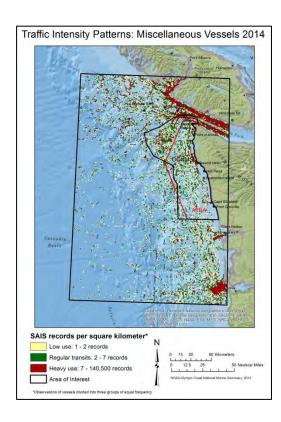


Figure 7: Miscellaneous vessel use of WA outer coast, 2014.

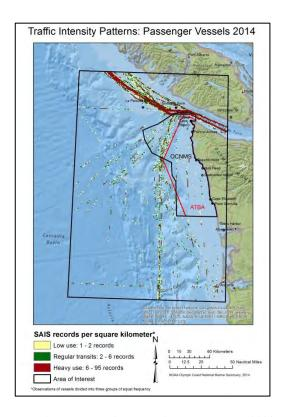


Figure 6: Passenger Ship use of WA outer coast, 2014.

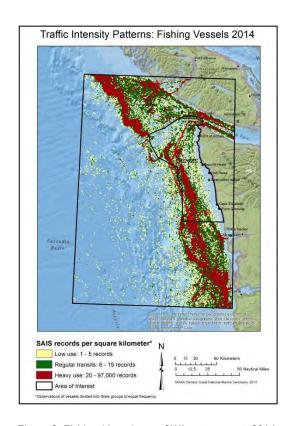


Figure 8: Fishing Vessel use of WA outer coast, 2014.

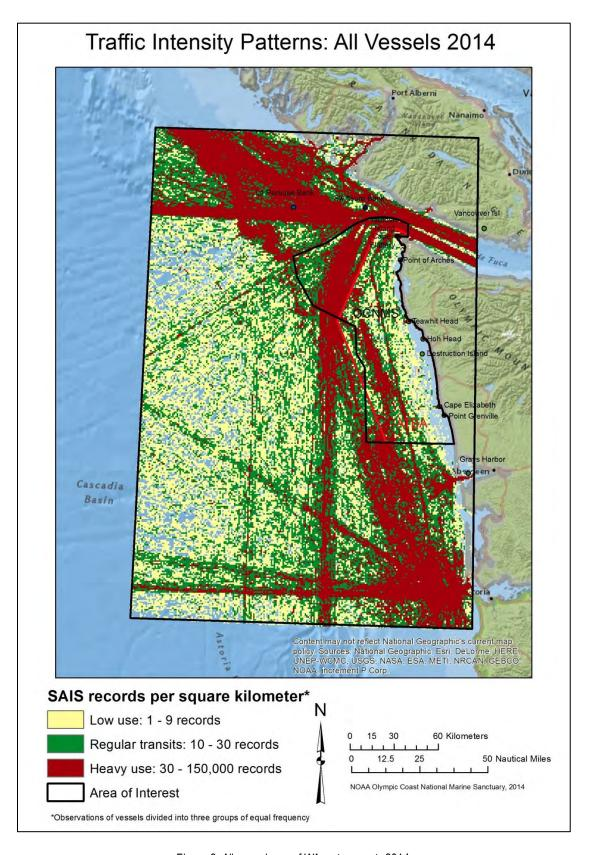


Figure 9: All vessel use of WA outer coast, 2014.



Figure 10: ATBA Information Flyer - Page 1; shows boundary and explains to which vessels it applies.

Why does the IMO establish ATBAs?

• The IMO establishes ATBAs in defined areas where navigation is very hazardous or where it is important to avoid casualties.

Why is it important for vessels to remain offshore and avoid this area?

- · Reduces risk of vessel grounding on shore
- Reduces risk of collision with small vessels traveling close to shore
- Allows more time for assistance to arrive to help a disabled vessel
- Increases protection of coastal resources
- In the event of an oil spill:
 - Allows more time for spill cleanup and containment crews to arrive
 - Decreases the chance of spill impacts on the shoreline
 - Increases spill evaporation and degradation time

How were the boundaries of the ATBA chosen?

- The boundaries were chosen to protect Sanctuary resources most at risk from vessel casualties.
- The boundaries are compatible with the Traffic Separation Scheme

How was the vessel applicability chosen for the ATBA?

- Vessels greater than 400 gross tons were selected because of the substantial amount of bunker
- fuel that they carry and the risk that a spill would pose to sanctuary resources

 Vessels that carry oil or hazardous materials in bulk as cargo or cargo residue were selected due to the risk that a spill would pose to sanctuary resources
- The ATBA applies to vessels solely in transit and does not apply to vessels engaged in activities
 otherwise allowed in the sanctuary, such as fishing and research. The ATBA also does not apply to government vessels, although they are encouraged to avoid the area when solely in transit.

Natural characteristics of the Olympic Coast National Marine Sanctuary:

- · 128 species of seabirds within the Sanctuary
- 29 species of whales, dolphins, and other marine mammals reside or visit the area
- · Washington State's only sea otter population
- · Many species of fish and shellfish harvested for commercial, subsistence or recreational purposes
- Over 300 species of resident intertidal invertebrates, aquatic plants, and fish
- Diverse habitat types supporting complex food chains, including kelp communities, rocky intertidal zones, sand beaches, and offshore rocks
- · Within the usual and accustomed fishing grounds of the Hoh, Makah, Quileute tribes and the Quinault Indian Nation
- Adjacent to Olympic National Park, Washington Islands National Wildlife Refuges, and Washington State Seashore Conservation Area

FOR MORE VESSEL TRAFFIC INFORMATION:

U.S.C.G. Sector Puget Sound, Waterways Management Division 1519 Alaskan Way S, Seattle, WA 98134

Phone: 206-217-6051

e-mail: SectorPugetSoundWWM@uscg.mil

http://www.uscg.mil/d13/cvts/

FOR MORE SANCTUARY INFORMATION OR COPIES OF THIS PUBLICATION:

Olympic Coast National Marine Sanctuary 115 East Railroad Ave, Port Angeles, WA 98362 Phone: 360-457-6622 Fax: 360-457-8496

e-mail: olympiccoast@noaa.gov

http://olympiccoast.noaa.gov/protect/incidentresponse/atba.htm



11/27/12

Figure 11: ATBA Information Flyer – Page 2; provides rationale for ATBA and information on OCNMS.